# CONNECTING OUR URBAN NEIGHBORHOODS


### **FAIRVIEW GREENWAY**

An investment to revitalize the eastern side of Anchorage's urban core.

The Fairview Greenway makes a significant contribution to the revitalization of the Fairview community, East Downtown and brings the urban neighborhoods together. It was identified as a goal as far back as 1995 in a Winter City District Design Charette. The Fairview Greenway represents an over-due investment in the public realm of the economically depressed Gambell/Ingra Street corridor. Such investments are typically perceived favorably by private capital markets as they constitute a valuable public amenity considered of high value by real estate developers.

# "Vision empowers one to bridge the gap between imagination and reality"

Of particular note is that the project "Closes the Loop" and creates a pedestrian/bicycle greenway trail around the entire urban core of our Winter City. Such a unique public amenity will stand out as an attractive feature contributing to a strong sense-of-place. The project represents an investment benefiting the entire urban core area.



# Creating a Winter City Vision

The proposed project is identified in the 2040 Anchorage Land Use
Plan and included in an upcoming amendment to the Fairview
Neighborhood Plan. The project constitutes a missing element in
Anchorage's green infrastructure. It connects the existing Chester
Creek, Coastal and Ship Creek greenway trails with a new
greenway within the Hyder Street right-of-way. Hyder Street is
transformed from a wide, asphalt wasteland into a "woonerf" style
pedestrian street for most of its length from 15<sup>th</sup> Avenue to 3<sup>rd</sup>
Avenue. The Fairview Greenway then winds around the old Native
Hospital site and connects up to the Coastal and Ship Creek Trails.

### **PHASING**

- Phase 1 constitutes construction of a separated pathway along the east side of Ingra Street north of 20<sup>th</sup> Avenue to 15<sup>th</sup> Avenue where it connects with an existing 15<sup>th</sup> Avenue trail. Approximately 200 feet south of 15<sup>th</sup> the Greenway takes advantage of topography and goes under Ingra Street via an enhanced ped/bike tunnel. Emerging on the west side, the trail heads in a northwesterly direction where it goes under 15<sup>th</sup> Avenue in another enhanced tunnel and emerging at the surface of Hyder Street. See Figure 1.
- Phase 2 converts Hyder Street from 15<sup>th</sup> Avenue to 9<sup>th</sup> Avenue into a pedestrian street modeled on the "woonerf" approach. The emphasis shifts from a street designed primarily for vehicles to a street designed for the lower speeds of bikes and pedestrians. Vehicles may still use the space but at a much lower speed while giving primacy to the non-motorized user.





Figure 1



## Creating a Winter City Vision

- Phase 3 continues the "woonerf" design from 9th Avenue to 7<sup>th</sup> Avenue where it enters an enhanced tunnel under 6th, 5<sup>th</sup> and 4<sup>th</sup> Avenues where it returns to the surface in the Hyder Street right-of-way between 4th and 3<sup>rd</sup> Avenues. See Figure 2.
- Phase 4° constructs an atgrade enhanced crossing of 3<sup>rd</sup> Avenue and connects to a new trail winding around the old Hospital site. There are likely to be two options available for trail users.

- From the Grass-roots of Our Community
  One option will travel along the north facing bluff until and trail. WOONERF
- EDESTRIAN STREET TREES AT EGGE OF RT. ANGLE TURN



- connecting with the existing Coastal Trail. Another option winds its way north and connects to the Ship Creek Greenbelt
- The proposed tunnels will not be just the utilitarian tunnels seen around town. They will be enhanced tunnels incorporating Winter City Design features. Such design elements will brighten up the tunnels by integrating more robust lighting treatments along with substantive creative art elements. See representative images.



Creating a Winter City Vision
From the Grass-roots of Qur Community

